# CERTIFICATIONS/APPROVALS

## MUNICIPALITY

THIS PLAN IS HEREBY APPROVED BY THE PLANNING BOARD OF THE TOWNSHIP OF CRANFORD, UNION COUNTY

BOARD CHAIRMAN

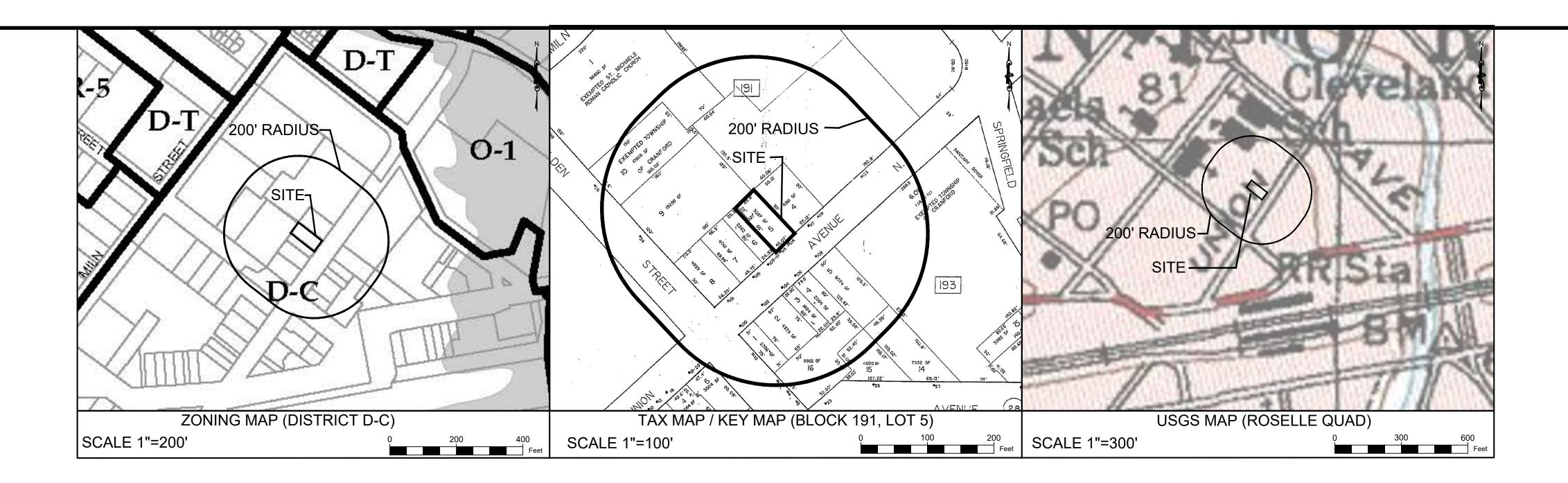
BOARD SECRETARY

BOROUGH ENGINEE

I HEREBY CERTIFY THAT I AM THE PRESENT OWNER OF THE REFERENCED PROPERTY AND THAT I CONSENT TO THE FILING OF THIS MINOR SITE PLAN WITH THE PLANNING BOARD OF THE TOWNSHIP OF CRANFORD

SURESH TANNA

DATE



## **GENERAL NOTES:**

- OWNER/APPLICANT SURESH TANNA 177 PARKSIDE DRIVE UNION, NJ, 07083 PHONE: 908-557-9000
- BOUNDARY INFORMATION SHOWN HEREON WAS TAKEN FROM A PLAN ENTITLED "BOUNDARY 2. AND TOPOGRAPHIC SURVEY", PREPARED BY SCHMIDT SURVEYING, DATED 05/29/2019 OR LAST REVISED.
- THESE PLANS ARE NOT TO BE USED AS SURVEYS. REFER TO REFERENCE SOURCES FOR 3. BOUNDARY AND TOPOGRAPHIC INFORMATION (NOTE # 2 ABOVE).
- 4. ALL ELEVATIONS GIVEN ARE ON USGS DATUM.
- THE SUBJECT PARCEL, BLOCK 191,LOT 5, CONSISTS OF 3587 S.F. (0.08 ACRES).
- NO DEED RESTRICTIONS OR COVENANTS ARE PROPOSED FOR THE SITE. 6.

NOTES:

- SEE ENGINEERING DETAIL SHEETS FOR ALL SITE DETAILS AND SUPPORTING NOTES
- THIS SET OF PLANS HAS BEEN PREPARED FOR THE PURPOSES OF MUNICIPAL AND AGENCY APPROVAL. THIS SET OF PLANS SHALL NOT BE UTILIZED FOR CONSTRUCTION DOCUMENTS UNTIL ALL CONDITIONS OF APPROVAL HAVE BEEN SATISFIED ON THE DRAWINGS AND EACH DRAWING HAS BEEN MARKED "ISSUED FOR CONSTRUCTION."
- THE LOCATION, TYPE, LINE, SIZE, DEPTH, ETC. OF ALL EXISTING UTILITIES, ARE APPROXIMATE. LOCATION OF SERVICE LATERALS MUST BE VERIFIED IN THE FIELD BY THE CONTRACTOR AND AT HIS OWN EXPENSE PRIOR TO THE START OF CONSTRUCTION. I

# CRANFORD TOWNSHIP ZONING REQUIREMENTS

ITEM	REQUIRED	PROPOSED	VARIANCE REQUESTED			
ZONING DISTRICT	D-C (DOWNTOWN CORE DISTRICT)					
PRINCIPLE BUILDING MINIMUM YARDS						
FRONT YARD (FT)	5 FT	0 FT	V			
SIDE YARD - EACH OF TWO SIDES (FT)	0	0 FT	-			
REAR YARD (FT)	10 FT	10 FT	-			
PRINCIPLE BUILDING MAXIMUM BULK STANDARDS						
MAXIMUM FLOOR AREA RATIO (FAR)	3.0	1.4	-			
MAXIMUM LOT IMPERVIOUS COVERAGE (%)	100%	100 %	-			
MAXIMUM BUILDING HEIGHT(FT)(STORIES)	45 FT (3 ST)	20 FT	-			
ACCESSORY BUILDING MAXIMUM BULK STANDARDS						
MAXIMUM BUILDING HEIGHT(FT)(STORIES)	45 (3 STORIES)	N/A	-			
MINIMUM DISTANCE FROM BUILDING TO 1 OR 2-FAMILY RESIDENCE ZONE (FT)	20 FT	N/A	-			

INDICATES THAT A VARIANCE IS REQUIRED

INDICATES NO VARIANCE IS REQUIRED

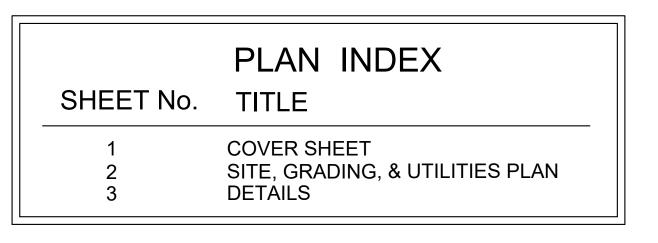
(ENC) INDICATES AN EXISTING NON-CONFORMING CONDITION

# MINOR SITE PLAN & C2 VARIANCE TANNA RETAIL

BLOCK 191, LOT 5 CRANFORD TOWNSHIP, UNION COUNTY, NEW JERSEY

PREPARED BY

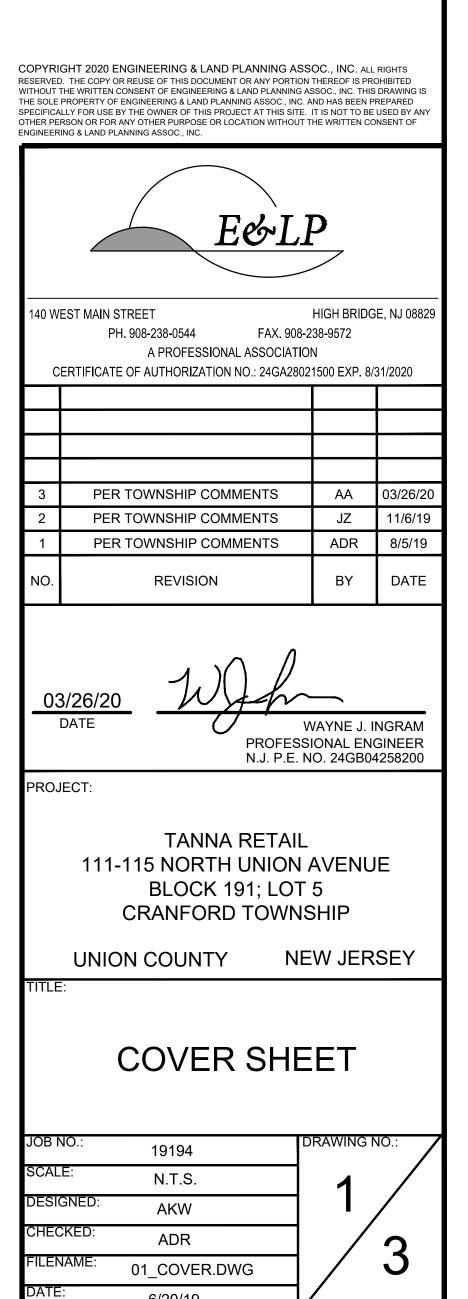
ENGINEERING & LAND PLANNING ASSOCIATES, INC. 140 WEST MAIN STREET, HIGH BRIDGE, NEW JERSEY 08829



OUTSIDE AGENCY APPROVALS:
1. COUNTY PLANNING BOARD

ADDITIONAL AGENCIES TO BE NOTIFIED				
PROPERTY OWNER	ADDRESS			
COMCAST CABLEVISION C/O - CORPORATION TRUST CO.	820 BEAR TAVERN ROAD WEST TRENTON, NJ 08628			
NEW JERSEY AMERICAN WATER, INC. ATTN: GIS SUPERVISOR	1025 LAUREL OAK ROAD VOORHEES, NJ 08043			
VERIZON EXECUTIVE OFFICES	1 VERIZON WAY ATTN: CORPORATE SECRETARY BASKING RIDGE, NJ 07920			
ELIZABETHTOWN GAS COMPANY ENGINEERING DEPARTMENT	520 GREEN LANE UNION , NJ 07083			
PUBLIC SERVICE ELECTRIC & GAS COMPANY MANAGER CORPORATE PROPERTIES	80 PARK PLAZA, T6B NEWARK, NJ 07101			
RAHWAY VALLEY SEWERAGE AUTHORITY ATTN: CHIEF ENGINEER	1050 EAST HAZELWOOD AVENUE RAHWAY, NJ 07065			
WESTFIELD LEADER NEWSPAPER	legals@goleader.com PHONE: 908-232-4407			
THE STAR LEDGER	legalads@njadvancemedia.com PHONE:732-902-4318 FAX: 732-243-2750			

200 FT CERTIFIED OWNERS' LIST					
BLOCK	LOT	PROPERTY OWNER	ADDRESS		
189	15.01	GOODMAN FAMILY PARTNERSHIP	23 NORTH AVE E CRANFORD, NJ 07016 RE: 29 UNION AVE N		
190	16.01	GOODMAN FAMILY PARTNERSHIP	23 NORTH AVE E CRANFORD, NJ 07016 RE: 27 UNION AVE N		
191	1	ST MICHAELS R C CHURCH	40 ALDEN ST CRANFORD , NJ 07016 RE: 40 ALDEN ST		
191	2	CLEVELAND PROPERTIES LLC	14 WINCHESTER LN HOLMDEL, NJ 07733 RE: 123 UNION AVE N		
191	4	117 NORTH UNION AVE LLC	117 UNION AVE N CRANFORD, NJ 07016 RE: 117 UNION AVE N		
191	6	ALBAN, BRUCE & JANICE	38 MORSE ST CRANFORD, NJ 07016 RE: 109 UNION AVE N		
191	7	DEPALA REALTY CO INC % MACK: A N	206 NORTH AVE WEST CRANFORD, NJ 07016 RE: 105 UNION AVE N		
191	8	PATSY REALTY % WARD & O'DONNELL	PO BOX 2547 WESTFIELD, NJ 07090 RE: 101 UNION AVE N		
191	9	BELL ATLANTIC-NJ % DUFF & PHELPS	PO BOX 2749 ADDISON, RX 75001 RE: 34 ALDEN ST		
191	10	TOWNSHIP OF CRANFORD	8 SPRINGFIELD AVE CRANFORD, NJ 07016 RE: 36 ALDEN ST		
192	5	S&P CRANFORD HOLDING LLC	118 LEXINGTON AVE CRANFORD, NJ 07016 RE: 18-20 UNION AVE N		
193	1	DEPALA REALTY CO INC % MACK: A N	206 NORTH AVE WEST CRANFORD, NJ 07016 RE: 100 UNION AVE N		
193	2	DEPALA REALTY CO INC % MACK: A N	206 NORTH AVE WEST CRANFORD, NJ 07016 RE: 102 UNION AVE N		
193	3	NORTH UNION HOLDINGS LLC	104 UNION AVE N CRANFORD, NJ 07016 RE: 104 UNION AVE N		
193	4	HAMILTON HOLDING CO % LA CORTE: P	101 MAPLE PL CRANFORD, NJ 07016 RE: 106 UNION AVE N		
193	5	CENTER POINT AT CRANFORD, LLC	108 UNION AVE N CRANFORD, NJ 07016 RE: 108 UNION AVE N		
193	6.01	TOWNSHIP OF CRANFORD	8 SPRINGFIELD AVE CRANFORD, NJ 07016 RE: 7 SPRINGFIELD AVE		
193	14	TOWNSHIP OF CRANFORD	8 SPRINGFIELD AVE CRANFORD, NJ 07016 RE: 27 NORTH AVE E		
193	15	RALPH BRUNETTE INC	101 FOREST AVE CRANFORD, NJ 07016 RE: 25 NORTH AVE E		
193	16	23 NORTH AVE ASSOC % GOODMAN REALTY	23 NORTH AVE E CRANFORD, NJ 07016 RE: 23 NORTH AVE E		
194	7	DEPALA REALTY CO INC % MACK: AN	206 NORTH AVE WEST CRANFORD, NJ 07016 RE: 105 UNION AVE N		



6/20/19

